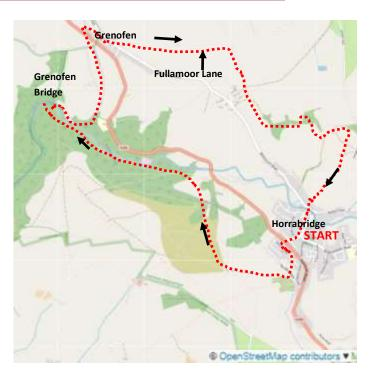
## The Four Bridges Walk











This walk starts in the village of Horrabridge between Yelverton and Tavistock on the A386.

The walk will take you up on to Roborough Down and then underneath the viaduct seen in the top photo. You will then walk through the Walkham valley to go under Gem bridge built in 2012 and carries route 27 cycle track. Then staying in the valley to walk the river bank to go over Grenofen bridge. Then climbing out of the valley and going through a long since disused railway tunnel and past mine workings you return to Horrabridge and walk back over the bridge in the middle of the village.

Wherever you have parked in Horrabridge walk back up towards the church fork left into Station Road and with the church on your left walk up to the A386. Cross over into Old Station Road and walk to the top of the road.



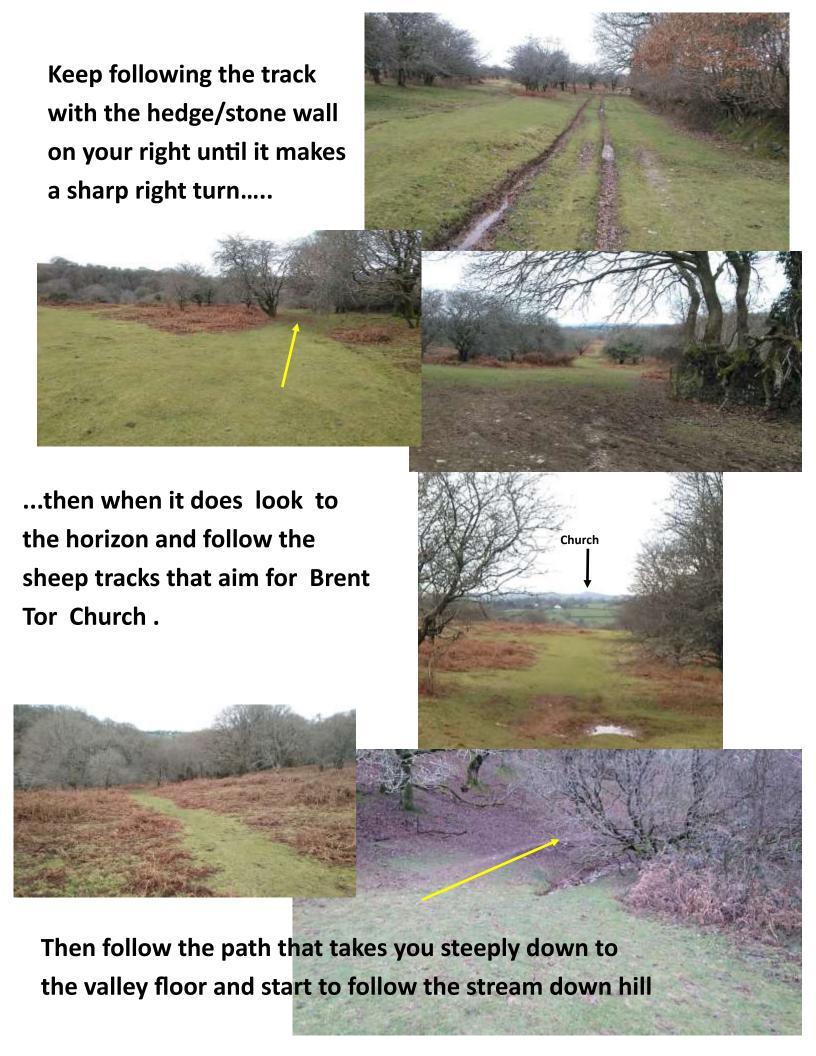
This is also a bus stop walk that stops at Drake's café. (The Three Bridges Walk.) This walk continues to Horrabridge to see all four bridges.



Go through the little gate and .....



..cross over the road and up the track perhaps pausing to read the information board all about Horrabridge.





## Keep to the left of the stream to go under the viaduct

Magpie Viaduct on the Tavistock branch of the South Devon railway.

Opened 22/06/1859, closed 31/12/1962. The original viaduct was built of granite and timber in 1859 to a design by Brunel. Rebuilt in 1902 in Staffordshire brick. The viaduct is 197.5m long and about 19m high.





Then follow the well used track through the woodland and turn left when you arrive a wide track that starts at the car park on your right



If you look towards the carpark you will see the spoil heaps of Wheel Franco copper mine. There was also a brickworks and you will see yellow clay in the path as you walk along.



If you want to go up on to the top of the bridge there is an access path up behind the gate







Keep on the right through the tunnel. You may need an umbrella and keep a look out for cyclists.

Just the other side of the tunnel turn right and walk up to Drake's Café on the A386.

Walk around to the other side of the café building.



Go down the gated road behind the café.....

....and turn right to walk up Whitchurch Road for about 100m....



...and opposite
Branson Park fork
left to walk up
Fullamoor lane for
slightly over a mile.

A footpath crosses the road and here turn right and go over the stile into a field.









Walk next to the hedge on your left all the way to the farm.





Go through the gate and then leave the farm by going over the ladder stile



When you reach the slate fronted Old Mine House keep right....



On reaching the field stay
on the right and at the top of
the field go through the opening...



...over the stream and immediately left up a fenced in path and over a stile.





Turn right when you reach this gate...

...and walk on down hill passing this huge spoil heap on your right.







Then when you reach this junction turn left .....

....to walk behind
Grimstone Manor.

When you have gone past the house ....



...fork left and walk along the access driveway.



About 50m before the drive meets the road turn right through the gate.

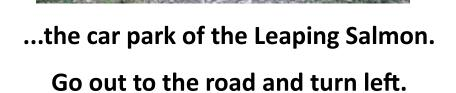
Through the parkland.

Across a track in the parkland

When you reach this gate go straight across the track and through the next gate



You are following a well used footpath that takes you down through the fields and gates and along a sunken path that come out in....







Horrabridge bridge a 14th century grade 1 listed bridge



Cross over the bridge and walk back to your car.